Jenkins Island Access Management Project

Public Information Meeting August 12, 2015

CONTACT INFORMATION					
Name DOUGLAS N. SKELLY CPM Community (if applicable) MARINGS GNE CLUB	Address PO BOX 7665 City/Zip HILTON HEAD LS, SC 29926 Phone 843-816-4611 Email DNSKELLY @ ADL. Com				
Name Community (<i>if applicable</i>) CC	Address City/Zip Phone Email				
Name DONNA WINTER SQUES WINTER Community (if applicable) MARINERS COVE CUB	Address 306 Mariners Cove Club City/Zip Z. W. Milton Plany 298. Phone HHZ, SC 29926 0676 Email Synn & Dana Walter com				
Name Auran + Rickey Vedes Community (if applicable)	Address 304 Marine Core City/Zip Theta Head, SC 29936 Phone 843-689-9604 Email Susan @ southernservices.hhi.con				
	For Office Use Only: # of # Entered into DB on by				







Jenkins Island Access Management Project

CONTACT INFORMATION				
Name Rob and Kim Moore Community (if applicable) Blue Heron Point	Address 10 Blue Heron City/Zip HHJ, 56229926 Phone 843-671-3007 Email Moore 1503@ Voa			
Name MANGER SMITH	Address 205 Mapriley (City/Zip HD SC 20 Phone 843 8164653			
Community (if applicable)	Email travel Shith @ ha			
Name Sandra McMichael	Address 503 MAriners Core City/Zip HHI Sc 29926 Phone 843-681.3044			
Community (if applicable) Marinexs Core	Phone 843. 601. 3527 Email Smemicharel @ savannah			
Name	Address City/Zip			
Community (if applicable)	Phone Email			



le
admunner
Care
9926
argeg- (M
h cardiology.com
y: #of# nby

Jenkins Island Access Management Project

Public Information Meeting August 12, 2015

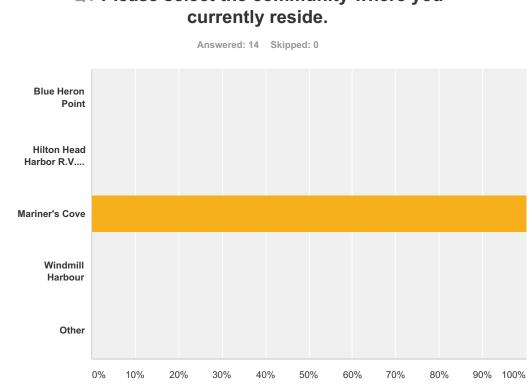
CONTACT INFORMATION					
Name RICK Caporale Community (if applicable) BA. County Council	Address City/Zip Phone Email				
Name Judith Tom Hillis Community (if applicable) Mariner's Coos	Address 2 William Neifon Thwy, aption City/Zip Aliton Handels, Sc 29926 Phone 681-5483 Email justituhi (lis a Hartoray.com)				
Name Community <i>(if applicable)</i>	Address City/Zip Phone				
Name Community <i>(if applicable)</i>	Email Address City/Zip Phone Email				
	For Office Use Only: # of # Entered into DB on by				





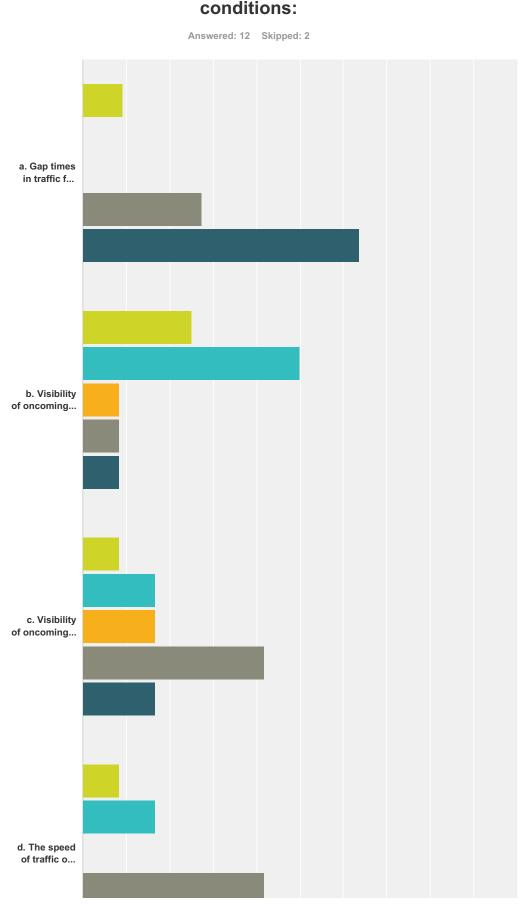


There are no responses.

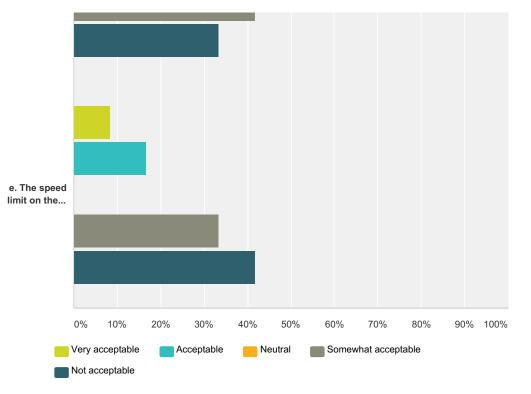


Q1	Please	select t	he co	ommunity	where	you
		curre	ently	reside.		

Answer Choices		Responses	
Blue Heron Point		0.00%	0
Hilton Head Harb	or R.V. Resort	0.00%	0
Mariner's Cove		100.00%	14
Windmill Harbour	r	0.00%	0
Other		0.00%	0
otal			14
# Oth	er	Date	

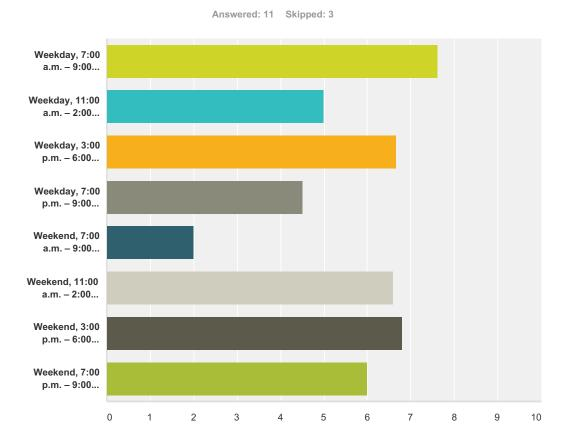


Q2 How satisfied are you with the following conditions:



	Very acceptable	Acceptable	Neutral	Somewhat acceptable	Not acceptable	Total
a. Gap times in traffic flow (Gap times refer to the amount of time between cars traveling on US 278 for a vehicle to cross/turn into the flow of traffic safely)	9.09% 1	0.00% 0	0.00%	27.27% 3	63.64% 7	11
b. Visibility of oncoming traffic from left	25.00%	50.00%	8.33%	8.33%	8.33%	12
c. Visibility of oncoming traffic from right	8.33%	16.67%	16.67%	41.67%	16.67%	12
d. The speed of traffic on US 278	8.33% 1	16.67% 2	0.00%	41.67% 5	33.33% 4	12
e. The speed limit on the J. Wilton Graves Bridge over Mackay Creek	8.33% 1	16.67% 2	0.00% 0	33.33% 4	41.67% 5	12

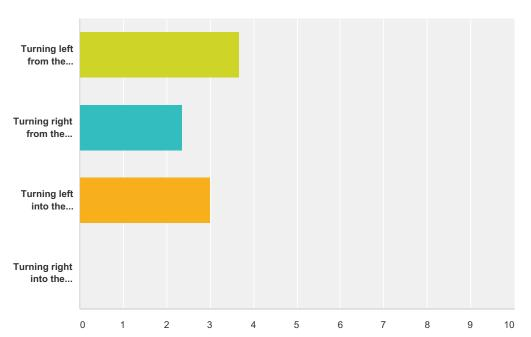
Q3 What time of day do you experience the most problems when turning in and out your community? (Please rank your top 3 – "1" being the time of day you have the most difficulty)



	1	2	3	4	5	6	7	8	Total	Score
Weekday, 7:00 a.m. – 9:00 a.m.	75.00%	12.50%	12.50%	0.00%	0.00%	0.00%	0.00%	0.00%		
	6	1	1	0	0	0	0	0	8	7.63
Weekday, 11:00 a.m. – 2:00 p.m.	0.00%	0.00%	0.00%	100.00%	0.00%	0.00%	0.00%	0.00%		
	0	0	0	1	0	0	0	0	1	5.00
Weekday, 3:00 p.m. – 6:00 p.m.	22.22%	44.44%	22.22%	0.00%	11.11%	0.00%	0.00%	0.00%		
	2	4	2	0	1	0	0	0	9	6.6
Weekday, 7:00 p.m. – 9:00 p.m.	0.00%	0.00%	50.00%	0.00%	0.00%	50.00%	0.00%	0.00%		
	0	0	1	0	0	1	0	0	2	4.5
Weekend, 7:00 a.m. – 9:00 a.m.	0.00%	0.00%	0.00%	0.00%	0.00%	0.00%	100.00%	0.00%		
	0	0	0	0	0	0	1	0	1	2.0
Weekend, 11:00 a.m. – 2:00 p.m.	20.00%	40.00%	20.00%	20.00%	0.00%	0.00%	0.00%	0.00%		
	1	2	1	1	0	0	0	0	5	6.6
Weekend, 3:00 p.m. – 6:00 p.m.	20.00%	40.00%	40.00%	0.00%	0.00%	0.00%	0.00%	0.00%		
	2	4	4	0	0	0	0	0	10	6.8
Weekend, 7:00 p.m. – 9:00 p.m.	0.00%	0.00%	100.00%	0.00%	0.00%	0.00%	0.00%	0.00%		
	0	0	2	0	0	0	0	0	2	6.0

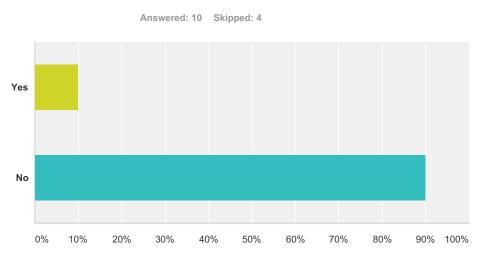
Q4 Which of the following movements on US 278 do you encounter the most difficulty? (Please rank your top 3 – "1" being the movement you have the most difficulty)





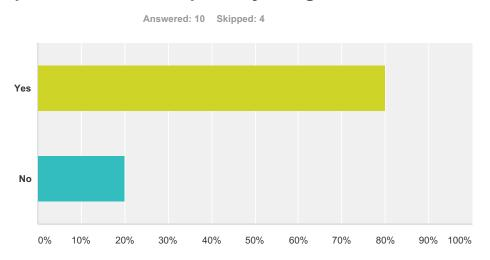
	1	2	3	4	Total	Score
Turning left from the neighborhood	66.67%	33.33%	0.00%	0.00%		
	8	4	0	0	12	3.67
Turning right from the neighborhood	9.09%	18.18%	72.73%	0.00%		
	1	2	8	0	11	2.36
Turning left into the neighborhood	25.00%	50.00%	25.00%	0.00%		
	3	6	3	0	12	3.00
Turning right into the neighborhood	0.00%	0.00%	0.00%	0.00%		
	0	0	0	0	0	0.00

Q5 Are you in favor of closing median crossovers?



Answer Choices	Responses
Yes	10.00% 1
No	90.00% 9
Total	10

Q6 Would you like to have a dedicated pedestrian and bike pathway along US 278?



Answer Choices	Responses
Yes	80.00% 8
No	20.00% 2
Total	10

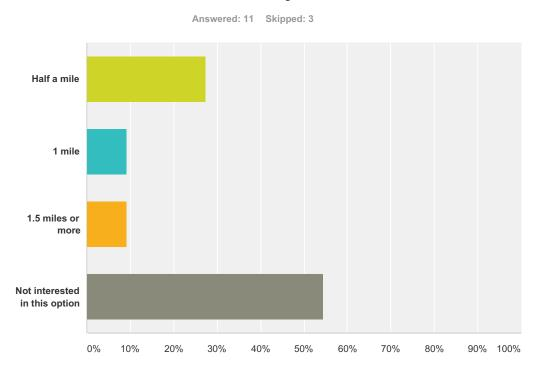
Q7 If you are a resident of Windmill Harbour Do you support the Windmill Harbour Neighborhood Association providing property for use as an access easement?

Answered: 0 Skipped: 14

! No matching responses.

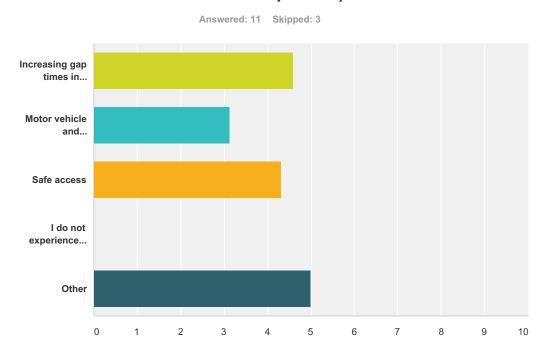
Answer Choices	Responses	
Yes	0.00% 0	
No	0.00% 0	
Not interested in this option	0.00% 0	
Total	0	

Q8 How far are you willing to travel to make only right hand turns into or out of your community?



Answer Choices	Responses	
Half a mile	27.27%	3
1 mile	9.09%	1
1.5 miles or more	9.09%	1
Not interested in this option	54.55%	6
Total		11

Q9 Which of the following traffic issues on Jenkins Island is most important to you? (Please rank your top 3 – "1" being the most important)



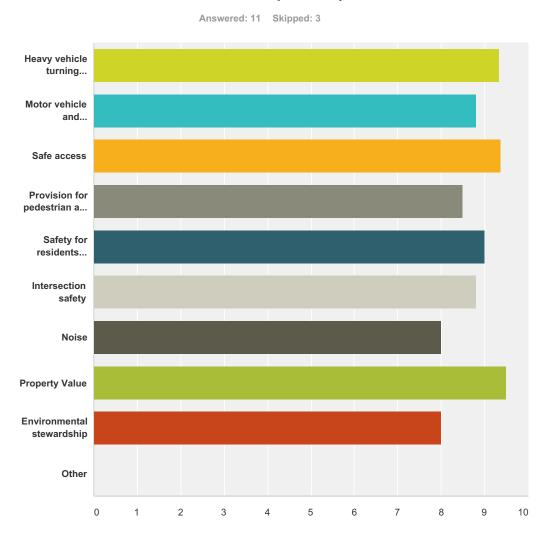
	1	2	3	4	5	Total	Score
Increasing gap times in traffic on US 278 to accommodate turns through the crossovers	70.00%	20.00%	10.00%	0.00%	0.00%		
and add provision for pedestrian and bike	7	2	1	0	0	10	4.60
Motor vehicle and bike/pedestrian movement	0.00%	12.50%	87.50%	0.00%	0.00%		
	0	1	7	0	0	8	3.13
Safe access	33.33%	66.67%	0.00%	0.00%	0.00%		
	3	6	0	0	0	9	4.33
do not experience problems with traffic on Jenkins Island.	0.00%	0.00%	0.00%	0.00%	0.00%		
	0	0	0	0	0	0	0.00
Other	100.00%	0.00%	0.00%	0.00%	0.00%		
	1	0	0	0	0	1	5.00

Q10 If you chose "other" above, please provide a description of the traffic issue.

Answered: 2 Skipped: 12

#	Responses	Date
1	Perhaps a flashing warning light about cars approaching the curve traveling off the island	7/30/2015 12:16 PM
2	traffic is acceptable, no more money wasted.	7/28/2015 4:03 PM

Q11 When evaluating a solution, which of the following issues are the most important to you? (Please rank your top 3 – "1" being the most important)



	1	2	3	4	5	6	7	8	9	10	Total	Score
Heavy vehicle turning movements and accommodations	33.33% 1	66.67% 2	0.00% 0	0.00% 0	0.00% 0	0.00% 0	0.00% 0	0.00% 0	0.00% 0	0.00% 0	3	9.33
Motor vehicle and bike/pedestrian movement	20.00% 1	40.00% 2	40.00% 2	0.00% 0	5	8.80						
Safe access	62.50% 5	12.50% 1	25.00%	0.00% 0	8	9.38						
Provision for pedestrian and bike	0.00% 0	50.00% 1	50.00% 1	0.00% 0	2	8.50						
Safety for residents within your neighborhood	33.33% 1	33.33% 1	33.33% 1	0.00% 0	3	9.00						
Intersection safety	0.00% 0	80.00% 4	20.00% 1	0.00% 0	5	8.80						

SurveyMonkey

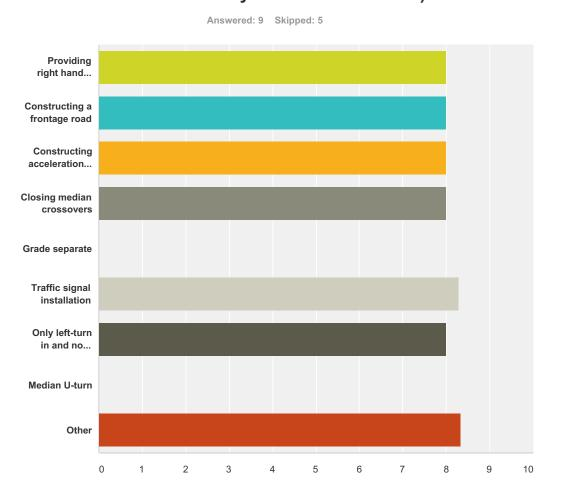
Noise	0.00%	0.00%	100.00%	0.00%	0.00%	0.00%	0.00%	0.00%	0.00%	0.00%		
	0	0	2	0	0	0	0	0	0	0	2	8.00
Property Value	75.00%	0.00%	25.00%	0.00%	0.00%	0.00%	0.00%	0.00%	0.00%	0.00%		
	3	0	1	0	0	0	0	0	0	0	4	9.50
Environmental stewardship	0.00%	0.00%	100.00%	0.00%	0.00%	0.00%	0.00%	0.00%	0.00%	0.00%		
	0	0	1	0	0	0	0	0	0	0	1	8.00
Other	0.00%	0.00%	0.00%	0.00%	0.00%	0.00%	0.00%	0.00%	0.00%	0.00%		
	0	0	0	0	0	0	0	0	0	0	0	0.00

Q12 If you chose "other" above, please provide a description of the issue as it relates to the solution.

Answered: 1 Skipped: 13

#	Responses	Date
1	does "heavy vehicle" mean trucks? not clear	7/30/2015 12:18 PM

Q13 Of the following solutions, which addresses your traffic concerns?(Please rank your top 3 – "1" being the solution that best addresses your traffic concerns)



	1	2	3	4	5	6	7	8	9	Total	Score
Providing right hand turns for entrance and	50.00%	0.00%	50.00%	0.00%	0.00%	0.00%	0.00%	0.00%	0.00%		
exit to/from communities	2	0	2	0	0	0	0	0	0	4	8.00
Constructing a frontage road	0.00%	100.00%	0.00%	0.00%	0.00%	0.00%	0.00%	0.00%	0.00%		
	0	2	0	0	0	0	0	0	0	2	8.00
Constructing acceleration/deceleration lanes	33.33%	33.33%	33.33%	0.00%	0.00%	0.00%	0.00%	0.00%	0.00%		
	1	1	1	0	0	0	0	0	0	3	8.00
Closing median crossovers	0.00%	100.00%	0.00%	0.00%	0.00%	0.00%	0.00%	0.00%	0.00%		
	0	1	0	0	0	0	0	0	0	1	8.00
Grade separate	0.00%	0.00%	0.00%	0.00%	0.00%	0.00%	0.00%	0.00%	0.00%		
	0	0	0	0	0	0	0	0	0	0	0.00
Traffic signal installation	57.14%	14.29%	28.57%	0.00%	0.00%	0.00%	0.00%	0.00%	0.00%		
	4	1	2	0	0	0	0	0	0	7	8.29
Only left-turn in and no left-turn out from	0.00%	100.00%	0.00%	0.00%	0.00%	0.00%	0.00%	0.00%	0.00%		
communities	0	1	0	0	0	0	0	0	0	1	8.00

SurveyMonkey

Median U-turn	0.00%	0.00%	0.00%	0.00%	0.00%	0.00%	0.00%	0.00%	0.00%		
	0	0	0	0	0	0	0	0	0	0	0.00
Other	66.67%	0.00%	33.33%	0.00%	0.00%	0.00%	0.00%	0.00%	0.00%		
	2	0	1	0	0	0	0	0	0	3	8.33

Q14 If you chose "other" above, please provide a description of the suggested solution.

Answered: 3 Skipped: 11

#	Responses	Date
1	INSTALL A TRAFFIC LIGHT AT THE END OF THE CROSS-ISLAND 9WHERE IT CURRENTLY ENDS) TO KEEP GAPS IN TRAFFIC DUE TO THE NEW FLY-OVER.	8/12/2015 2:56 PM
2	increase gap time for lights both 278 and bluffton parkway allowing residents time for movement	7/31/2015 12:30 PM
3	leave as is	7/28/2015 4:05 PM

Q15 Please provide any additional comments.

Answered: 5 Skipped: 9

#	Responses	Date
1	If the speed was reduced on cars coming across the brdige that would help a lot. There is no reason to have it at 50mph 35mph would be more like it as people tend to accelrate going down hill anyway	8/12/2015 4:20 PM
2	People coming over the bridge on to island often switch lanes once on island and cause dangerous situations for drivers pulling out of Mariner's Cove either going right or going across the median and turning left. It has been very frustrating . Most of the times both lanes have to stop to let me cross over when the traffic slows to a crawl.	8/12/2015 2:05 PM
3	keep Median crossover for 2 William Hilton Parkway, Increase gap times, traffic light alternation to allow residents time for movement, bike path for 278	7/31/2015 12:34 PM
4	The traffic situation is the one drawback to where I live (Mariner's Cove). I am a cautious driver and frequently go down 278 to make a u-turn rather than try to cross the median to go to Bluffton. It's so bad I stay home on Saturday because I can't safely turn left into MC because of oncoming tourist traffic. Also visibility of oncoming cars coming around curve is a problem. I expect flyover is going to make it worse.	7/30/2015 12:26 PM
5	A traffic light at the base of the Bridge would solve the problems for our community and Windmill Harbor	7/28/2015 4:39 PM

Q16 Please provide your contact information.

Answered: 9 Skipped: 5

Answer Choices	Responses	
Name	100.00%	9
Company	0.00%	0
Property Address	100.00%	9
Mailing Address (if different than above)	44.44%	4
City/Town	100.00%	9
State/Province	100.00%	9
ZIP/Postal Code	100.00%	9
Country	0.00%	0
Email Address	100.00%	9
Phone Number	0.00%	0

#	Name	Date
1	Janet W. Miller	8/12/2015 4:20 PM
2	MAUREEN P SMITH	8/12/2015 2:57 PM
3	Natasha Seguin	8/12/2015 2:18 PM
4	alyce sewell	8/12/2015 2:05 PM
5	Margo Merchant	8/5/2015 3:02 PM
6	Michael Abbate	7/31/2015 12:34 PM
7	Judith Hillis	7/30/2015 12:26 PM
8	James and Sharon Rusin	7/28/2015 8:52 PM
9	Lourdes Ludlow	7/28/2015 4:39 PM
#	Company	Date
	There are no responses.	
#	Property Address	Date
1	102 Mariner's Cove	8/12/2015 4:20 PM
2	205 MARINERS COVE	8/12/2015 2:57 PM
3	2 William Hilton Parkway Unit 204	8/12/2015 2:18 PM
4	2 william hilton parkway #apt 305	8/12/2015 2:05 PM
5	2 William Hilton Pkwy	8/5/2015 3:02 PM
6	402 Mariners Cove Club	7/31/2015 12:34 PM
7	2 William Hilton Parkway, Apt. 104	7/30/2015 12:26 PM
8	301 Mariners Cove	7/28/2015 8:52 PM
9	505 Mariners Cove Club	7/28/2015 4:39 PM
#	Mailing Address (if different than above)	Date

1	5123 45th ST NW	8/12/2015 4:20 PM
2	2 WILLIMA HILTON PKWY #205	8/12/2015 2:57 PM
3	PO Box 22268	8/12/2015 2:18 PM
4	206 Mariners Cove Club	8/5/2015 3:02 PM
#	City/Town	Date
1	Washington	8/12/2015 4:20 PM
2	HILTON HEAD ISLAND	8/12/2015 2:57 PM
3	Hilton Head Island	8/12/2015 2:18 PM
4	hilton head	8/12/2015 2:05 PM
5	Hilton Head Island	8/5/2015 3:02 PM
6	Hilton Head Island	7/31/2015 12:34 PM
7	Hilton Head Is.	7/30/2015 12:26 PM
8	Hilton Head Island	7/28/2015 8:52 PM
9	HHI	7/28/2015 4:39 PM
#	State/Province	Date
1	DC	8/12/2015 4:20 PM
2	SC	8/12/2015 2:57 PM
3	SC	8/12/2015 2:18 PM
4	south carolina	8/12/2015 2:05 PM
5	SC	8/5/2015 3:02 PM
6	SC	7/31/2015 12:34 PM
7	sc	7/30/2015 12:26 PM
8	SC	7/28/2015 8:52 PM
9	SC	7/28/2015 4:39 PM
#	ZIP/Postal Code	Date
1	20016	8/12/2015 4:20 PM
2	29926	8/12/2015 2:57 PM
3	29925	8/12/2015 2:18 PM
4	29926	8/12/2015 2:05 PM
5	29926	8/5/2015 3:02 PM
6	29926	7/31/2015 12:34 PM
7	29926	7/30/2015 12:26 PM
8	29926	7/28/2015 8:52 PM
9	29926	7/28/2015 4:39 PM
#	Country	Date
	There are no responses.	
#	Email Address	Date
1	millerkontos@yahoo.com	8/12/2015 4:20 PM
2	travelsmith@hargray.com	8/12/2015 2:57 PM
3	natasha@arbornature.com	8/12/2015 2:18 PM
4	biskers2@gmail.com	8/12/2015 2:05 PM
	1	1

SurveyMonkey

5	margo.merchant@gsa.gov	8/5/2015 3:02 PM
6	mike.abbate@hotmail.com	7/31/2015 12:34 PM
7	judithhillis@hargray.com	7/30/2015 12:26 PM
8	SharonRusin@yahoo.com	7/28/2015 8:52 PM
9	bola@roadrunner.com	7/28/2015 4:39 PM
#	Phone Number	Date
	There are no responses.	